

From www.planning.vic.gov.au at 16 May 2024 09:21 AM

#### **PROPERTY DETAILS**

Lot and Plan Number: Lot 1 TP821650

Address: 672-688 WALNUT AVENUE MILDURA 3500

Standard Parcel Identifier (SPI): 1\TP821650

Local Government Area (Council): MILDURA www.mildura.vic.gov.au

Council Property Number: 22938

Planning Scheme: Mildura Planning Scheme - Mildura

Directory Reference: Vicroads 534 G11

**UTILITIES STATE ELECTORATES** 

Rural Water Corporation: Lower Murray Water Legislative Council: **NORTHERN VICTORIA** 

Urban Water Corporation: Lower Murray Water Legislative Assembly: **MILDURA** 

Melbourne Water: Outside drainage boundary

Power Distributor: **POWERCOR OTHER** 

Registered Aboriginal Party: First People of the Millewa-Mallee

View location in VicPlan

#### **Planning Zones**

GENERAL RESIDENTIAL ZONE (GRZ)

GENERAL RESIDENTIAL ZONE - SCHEDULE 1 (GRZ1)



Note: labels for zones may appear outside the actual zone - please compare the labels with the legend

Copyright © - State Government of Victoria
Disclaimer: This content is provided for information purposes only. No claim is made as to the accuracy or authenticity of the content. The Victorian Government does not accept any liability to any

Notwithstanding this disclaimer, a vendor may rely on the information in this report for the purpose of a statement that land is in a bushfire prone area as required by section 32C (b) of the Sale of Land 1962 (Vic).

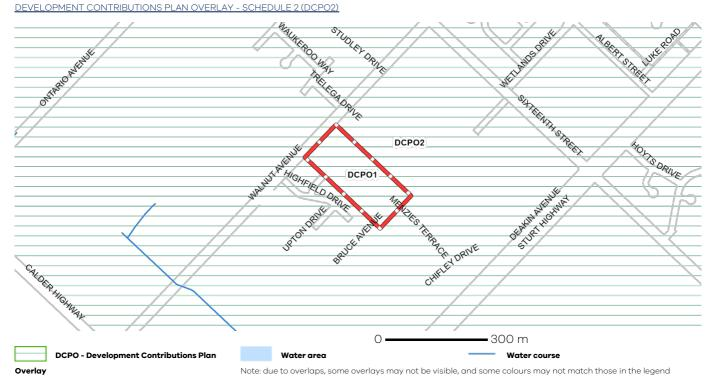
PLANNING PROPERTY REPORT: Lot 1 TP821650

Page 1 of 6



### **Planning Overlays**

DEVELOPMENT CONTRIBUTIONS PLAN OVERLAY (DCPO) DEVELOPMENT CONTRIBUTIONS PLAN OVERLAY - SCHEDULE 1 (DCPO1)



DESIGN AND DEVELOPMENT OVERLAY (DDO)

DESIGN AND DEVELOPMENT OVERLAY - SCHEDULE 8 (DDO8)



Note: due to overlaps, some overlays may not be visible, and some colours may not match those in the legend

Copyright © - State Government of Victoria
Disclaimer: This content is provided for information purposes only. No claim is made as to the accuracy or authenticity of the content. The Victorian Government does not accept any liability to any person for the information provided.

Read the full disclaimer at <a href="https://www.delwp.vic.gov.au/disclaimer">https://www.delwp.vic.gov.au/disclaimer</a>

Notwithstanding this disclaimer, a vendor may rely on the information in this report for the purpose of a statement that land is in a bushfire prone area as required by section 32C (b) of the Sale of Land 1962 (Vic).



#### **Planning Overlays**

DEVELOPMENT PLAN OVERLAY (DPO)

DEVELOPMENT PLAN OVERLAY - SCHEDULE 1 (DPO1)



Note: due to overlaps, some overlaps may not be visible, and some colours may not match those in the legend of the colours may not be visible, and some colours may not match those in the legend of the colours may not be visible, and some colours may not match those in the legend of the colours may not be visible, and some colours may not match those in the legend of the colours may not be visible, and some colours may not match those in the legend of the colours may not be visible, and some colours may not match those in the legend of the colours may not be visible, and some colours may not match those in the legend of the colours may not be visible, and the colours may not match those in the legend of the colours may not be visible.

SPECIFIC CONTROLS OVERLAY (SCO)

SPECIFIC CONTROLS OVERLAY - PS MAP REF SCO1 SCHEDULE (SCO1)



Note: due to overlaps, some overlays may not be visible, and some colours may not match those in the legend

Copyright ® - State Government of Victoria
Disclaimer: This content is provided for information purposes only. No claim is made as to the accuracy or authenticity of the content. The Victorian Government does not accept any liability to any person for the information provided.

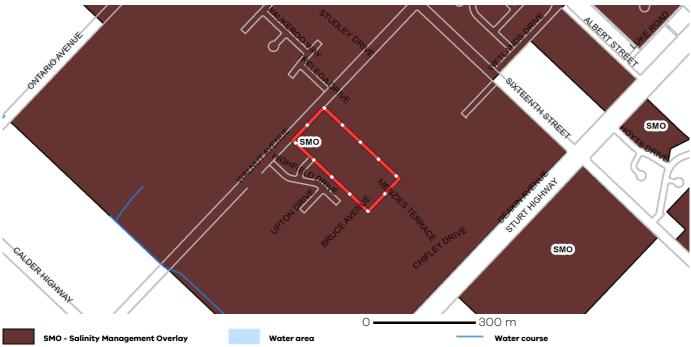
Read the full disclaimer at <a href="https://www.delwp.vic.gov.au/disclaimer">https://www.delwp.vic.gov.au/disclaimer</a>

Notwithstanding this disclaimer, a vendor may rely on the information in this report for the purpose of a statement that land is in a bushfire prone area as required by section 32C (b) of the Sale of Land 1962 (Vic).



# **Planning Overlays**

SALINITY MANAGEMENT OVERLAY (SMO) SALINITY MANAGEMENT OVERLAY SCHEDULE (SMO)

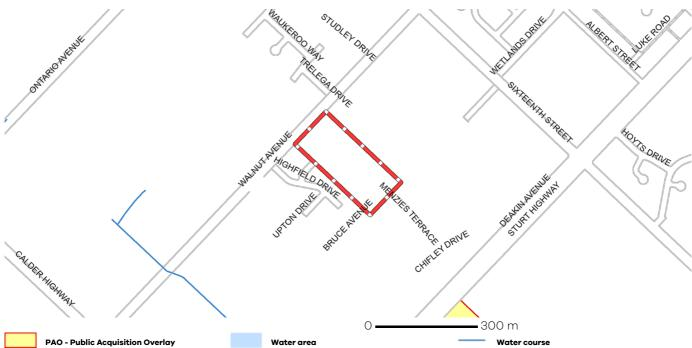


Note: due to overlaps, some overlaps may not be visible, and some colours may not match those in the legend of the colours may not be visible, and some colours may not match those in the legend of the colours may not be visible, and some colours may not match those in the legend of the colours may not be visible, and some colours may not match those in the legend of the colours may not be visible, and some colours may not match those in the legend of the colours may not be visible, and some colours may not match those in the legend of the colours may not be visible, and some colours may not match those in the legend of the colours may not be visible, and the colours may not match those in the legend of the colours may not be visible.

OTHER OVERLAYS

Other overlays in the vicinity not directly affecting this land

PUBLIC ACQUISITION OVERLAY (PAO)



Note: due to overlaps, some overlays may not be visible, and some colours may not match those in the legend

Copyright © - State Government of Victoria
Disclaimer: This content is provided for information purposes only. No claim is made as to the accuracy or authenticity of the content. The Victorian Government does not accept any liability to any person for the information provided.

Read the full disclaimer at <a href="https://www.delwp.vic.gov.au/disclaimer">https://www.delwp.vic.gov.au/disclaimer</a>

Notwithstanding this disclaimer, a vendor may rely on the information in this report for the purpose of a statement that land is in a bushfire prone area as required by section 32C (b) of the Sale of Land 1962 (Vic).



# **Further Planning Information**

Planning scheme data last updated on 8 May 2024.

A planning scheme sets out policies and requirements for the use, development and protection of land. This report provides information about the zone and overlay provisions that apply to the selected land. Information about the State and local policy, particular, general and operational provisions of the local planning scheme that may affect the use of this land can be obtained by contacting the local council or by visiting <a href="https://www.planning.vic.gov.au">https://www.planning.vic.gov.au</a>

This report is NOT a Planning Certificate issued pursuant to Section 199 of the Planning and Environment Act 1987. It does not include information about exhibited planning scheme amendments, or zonings that may abut the land. To obtain a Planning Certificate go to Titles and Property Certificates at Landata - https://www.landata.vic.gov.au

For details of surrounding properties, use this service to get the Reports for properties of interest.

To view planning zones, overlay and heritage information in an interactive format visit https://mapshare.maps.vic.gov.au/vicplan

For other information about planning in Victoria visit <a href="https://www.planning.vic.gov.au">https://www.planning.vic.gov.au</a>

Copyright ® - State Government of Victoria
Disclaimer: This content is provided for information purposes only. No claim is made as to the accuracy or authenticity of the content. The Victorian Government does not accept any liability to any person for the information provided.

Read the full disclaimer at <a href="https://www.delwp.vic.gov.au/disclaimer">https://www.delwp.vic.gov.au/disclaimer</a>

Notwithstanding this disclaimer, a vendor may rely on the information in this report for the purpose of a statement that land is in a bushfire prone area as required by section 32C (b) of the Sale of Land 1962 (Vic).

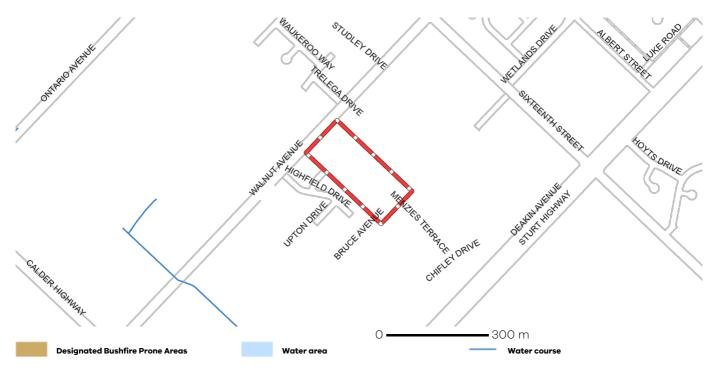


#### **Designated Bushfire Prone Areas**

This parcel is not in a designated bushfire prone area. No special bushfire construction requirements apply. Planning provisions may apply.

Where part of the property is mapped as BPA, if no part of the building envelope or footprint falls within the BPA area, the BPA construction requirements do not apply.

Note: the relevant building surveyor determines the need for compliance with the bushfire construction requirements.



Designated BPA are determined by the Minister for Planning following a detailed review process. The Building Regulations 2018, through adoption of the Building Code of Australia, apply bushfire protection standards for building works in designated BPA.

Designated BPA maps can be viewed on VicPlan at https://mapshare.vic.gov.au/vicplan/ or at the relevant local council.

Create a BPA definition plan in VicPlan to measure the BPA.

Information for lot owners building in the BPA is available at <a href="https://www.planning.vic.gov.au">https://www.planning.vic.gov.au</a>.

Further information about the building control system and building in bushfire prone areas can be found on the Victorian Building Authority website https://www.vba.vic.gov.au. Copies of the Building Act and Building Regulations are available from http://www.legislation.vic.gov.au. For Planning Scheme Provisions in bushfire areas visit <a href="https://www.planning.vic.gov.au">https://www.planning.vic.gov.au</a>

#### **Native Vegetation**

Native plants that are indigenous to the region and important for biodiversity might be present on this property. This could include trees, shrubs, herbs, grasses or aquatic plants. There are a range of regulations that may apply including need to obtain a planning permit under Clause 52.17 of the local planning scheme. For more information see Native Vegetation (Clause 52.17) with local variations in Native Vegetation (Clause 52.17) Schedule

To help identify native vegetation on this property and the application of Clause 52.17 please visit the Native Vegetation Information Management system <a href="https://nvim.delwp.vic.gov.au/">https://nvim.delwp.vic.gov.au/</a> and <a href="https://nvim.delwp.vic.gov.au/">Native vegetation (environment.vic.gov.au/</a> or please contact your relevant council.

You can find out more about the natural values on your property through NatureKit NatureKit (environment.vic.gov.au)

Copyright © - State Government of Victoria
Disclaimer: This content is provided for information purposes only. No claim is made as to the accuracy or authenticity of the content. The Victorian Government does not accept any liability to any

Notwithstanding this disclaimer, a vendor may rely on the information in this report for the purpose of a statement that land is in a bushfire prone area as required by section 32C (b) of the Sale of Land 1962 (Vic).