PLANNING PROPERTY REPORT



From www.planning.vic.gov.au at 03 May 2024 10:17 AM

PROPERTY DETAILS		
Lot and Plan Number:	Lot 8 TP110266	
Address:	258 SUTTON GRANGE ROAD SEDGWICK 3551	
Standard Parcel Identifier (SPI):	8\TP110266	
Local Government Area (Council):	GREATER BENDIGO	www.bendigo.vic.gov.au
Council Property Number:	247081 (Part)	
Planning Scheme:	Greater Bendigo	<u> Planning Scheme - Greater Bendigo</u>
Directory Reference:	Vicroads 44 G8	

This parcel is one of 25 parcels comprising the property. For full parcel details get the free Property report at Property Reports

STATE ELECTORATES

Registered Aboriginal Party: Dja Dja Wurrung Clans Aboriginal

Corporation

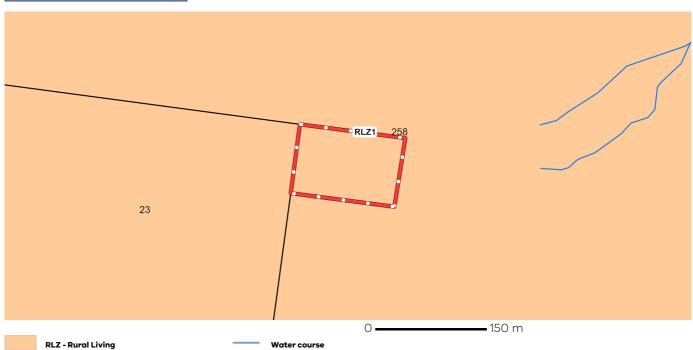
UTILITIES

Rural Water Corporation:	Goulburn-Murray Water	Legislative Council:	NORTHERN VICTORIA
Urban Water Corporation:	Coliban Water	Legislative Assembly:	BENDIGO EAST
Melbourne Water:	Outside drainage boundary		
Power Distributor:	POWERCOR	OTHER	

View location in VicPlan

Planning Zones

RURAL LIVING ZONE (RLZ) RURAL LIVING ZONE - SCHEDULE 1 (RLZ1)



Note: labels for zones may appear outside the actual zone - please compare the labels with the legend.

Copyright @ - State Government of Victoria Disclaimer: This content is provided for information purposes only. No claim is made as to the accuracy or authenticity of the content. The Victorian Government does not accept any liability to any person for the information provided. Read the full disclaimer at <u>https://www.delwp.vic.gov.au/disclaimer</u>

Notwithstanding this disclaimer, a vendor may rely on the information in this report for the purpose of a statement that land is in a bushfire prone area as required by section 32C (b) of the Sale of Land 1962 (Vic).

PLANNING PROPERTY REPORT



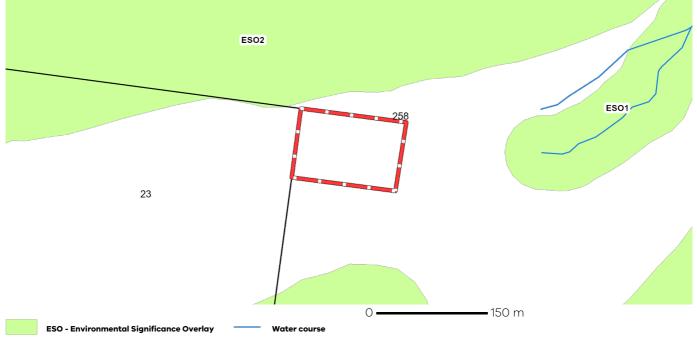
Planning Overlay

None affecting this land - there are overlays in the vicinity

OTHER OVERLAYS

Other overlays in the vicinity not directly affecting this land

ENVIRONMENTAL SIGNIFICANCE OVERLAY (ESO)



Note: due to overlaps, some overlays may not be visible, and some colours may not match those in the legend

Further Planning Information

Planning scheme data last updated on 7 December 2023.

A planning scheme sets out policies and requirements for the use, development and protection of land. This report provides information about the zone and overlay provisions that apply to the selected land. Information about the State and local policy, particular, general and operational provisions of the local planning scheme that may affect the use of this land can be obtained by contacting the local council or by visiting https://www.planning.vic.gov.au

This report is NOT a Planning Certificate issued pursuant to Section 199 of the Planning and Environment Act 1987. It does not include information about exhibited planning scheme amendments, or zonings that may abut the land. To obtain a Planning Certificate go to Titles and Property Certificates at Landata - https://www.landata.vic.gov.au

For details of surrounding properties, use this service to get the Reports for properties of interest.

To view planning zones, overlay and heritage information in an interactive format visit https://mapshare.maps.vic.gov.au/vicplan

For other information about planning in Victoria visit <u>https://www.planning.vic.gov.au</u>

Notwithstanding this disclaimer, a vendor may rely on the information in this report for the purpose of a statement that land is in a bushfire prone area as required by section 32C (b) of the Sale of Land 1962 (Vic).

Copyright (a) - State Government of Victoria Disclaimer: This content is provided for information purposes only. No claim is made as to the accuracy or authenticity of the content. The Victorian Government does not accept any liability to any **Disclaimer:** This content is provided for information purposes only. person for the information provided. Read the full disclaimer at <u>https://www.delwp.vic.gov.au/disclaimer</u>

PLANNING PROPERTY REPORT

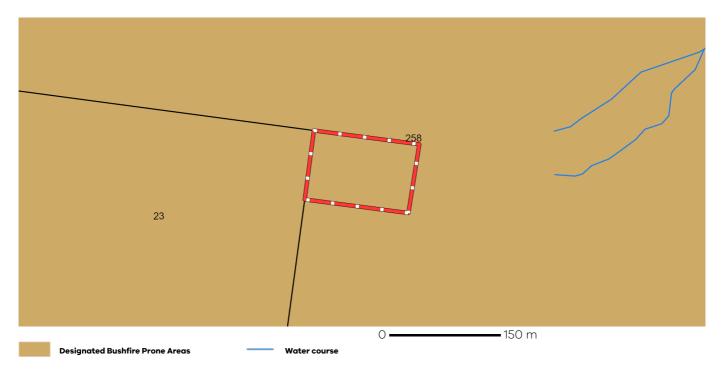


Designated Bushfire Prone Areas

This parcel is in a designated bushfire prone area. Special bushfire construction requirements apply to the part of the property mapped as a designated bushfire prone area (BPA). Planning provisions may apply.

Where part of the property is mapped as BPA, if no part of the building envelope or footprint falls within the BPA area, the BPA construction requirements do not apply.

Note: the relevant building surveyor determines the need for compliance with the bushfire construction requirements.



Designated BPA are determined by the Minister for Planning following a detailed review process. The Building Regulations 2018, through adoption of the Building Code of Australia, apply bushfire protection standards for building works in designated BPA.

Designated BPA maps can be viewed on VicPlan at https://mapshare.vic.gov.au/vicplan/ or at the relevant local council.

Create a BPA definition plan in VicPlan to measure the BPA.

Information for lot owners building in the BPA is available at <u>https://www.planning.vic.gov.au</u>.

Further information about the building control system and building in bushfire prone areas can be found on the Victorian Building Authority website https://www.vba.vic.gov.au. Copies of the Building Act and Building Regulations are available from http://www.legislation.vic.gov.au. For Planning Scheme Provisions in bushfire areas visit https://www.planning.vic.gov.au

Native Vegetation

Native plants that are indigenous to the region and important for biodiversity might be present on this property. This could include trees, shrubs, herbs, grasses or aquatic plants. There are a range of regulations that may apply including need to obtain a planning permit under Clause 52.17 of the local planning scheme. For more information see Native Vegetation (Clause 52.17) with local variations in Native Vegetation (Clause 52.17) Schedule

To help identify native vegetation on this property and the application of Clause 52.17 please visit the Native Vegetation Information Management system https://nvim.delwp.vic.gov.au/and Native vegetation (environment.vic.gov.au) or please contact your relevant council.

You can find out more about the natural values on your property through NatureKit NatureKit (environment.vic.gov.au)

Notwithstanding this disclaimer, a vendor may rely on the information in this report for the purpose of a statement that land is in a bushfire prone area as required by section 32C (b) of the Sale of Land 1962 (Vic).

Copyright @ - State Government of Victoria Disclaimer: This content is provided for information purposes only. No claim is made as to the accuracy or authenticity of the content. The Victorian Government does not accept any liability to any **Disclaimer:** This content is provided for information purposes only. person for the information provided. Read the full disclaimer at <u>https://www.delwp.vic.gov.au/disclaimer</u>