

**Aboriginal Corporation** 

From www.planning.vic.gov.au at 06 May 2024 02:42 AM

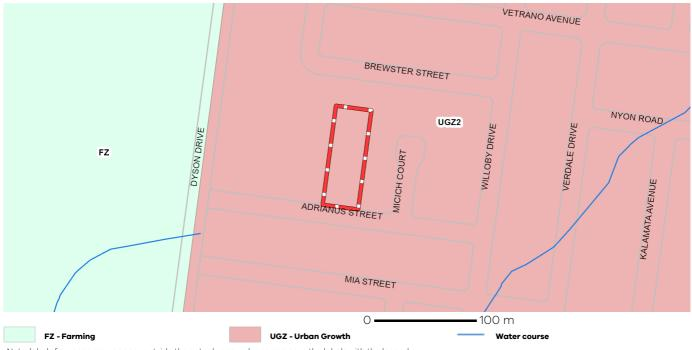
PROF	PERTY	DETAI	LS

Lot and Plan Number:	Lot 5 PS830182		
Address:	9 ADRIANUS STREET A	ALFREDTON 3350	
Standard Parcel Identifier (SPI):	5\PS830182		
Local Government Area (Council):	BALLARAT		www.ballarat.vic.gov.au
Council Property Number:	2068706		
Planning Scheme:	Ballarat		Planning Scheme - Ballarat
Directory Reference:	Vicroads 565 L8		
UTILITIES		STATE ELECTORATES	
Rural Water Corporation: South	ern Rural Water	Legislative Council:	WESTERN VICTORIA
Urban Water Corporation: Centre	al Highlands Water	Legislative Assembly:	WENDOUREE
Melbourne Water: Outsid	le drainage boundary		
Power Distributor: <b>POWE</b>	RCOR	OTHER	
		Registered Aboriginal Party:	Wadawurrung Traditional Owners

### View location in VicPlan

## **Planning Zones**

URBAN GROWTH ZONE (UGZ) URBAN GROWTH ZONE - SCHEDULE 2 (UGZ2)



Note: labels for zones may appear outside the actual zone - please compare the labels with the legend.

Copyright @ - State Government of Victoria Disclaimer: This content is provided for information purposes only. No claim is made as to the accuracy or authenticity of the content. The Victorian Government does not accept any liability to any person for the information provided. Read the full disclaimer at <u>https://www.delwp.vic.gov.au/disclaimer</u>



## **Planning Overlays**

# DEVELOPMENT CONTRIBUTIONS PLAN OVERLAY (DCPO)

DEVELOPMENT CONTRIBUTIONS PLAN OVERLAY - SCHEDULE 1 (DCPO1)



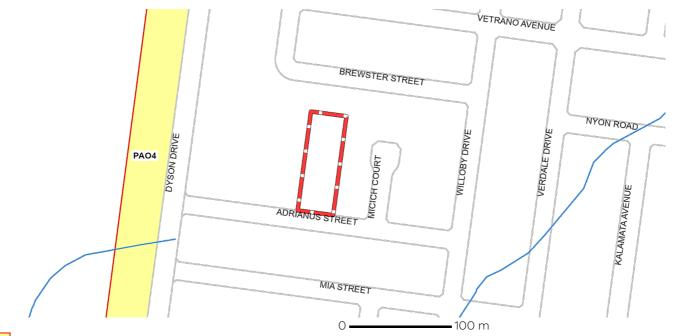
Overlay

Note: due to overlaps, some overlays may not be visible, and some colours may not match those in the legend

### OTHER OVERLAYS

Other overlays in the vicinity not directly affecting this land

## PUBLIC ACQUISITION OVERLAY (PAO)



### **PAO - Public Acquisition Overlay**

Note: due to overlaps, some overlays may not be visible, and some colours may not match those in the legend

Copyright © - State Government of Victoria Disclaimer: This content is provided for information purposes only. No claim is made as to the accuracy or authenticity of the content. The Victorian Government does not accept any liability to any person for the information provided. Read the full disclaimer at <a href="https://www.delwp.vic.gov.au/disclaimer">https://www.delwp.vic.gov.au/disclaimer</a>

Water course



## **Further Planning Information**

Planning scheme data last updated on 7 December 2023.

A planning scheme sets out policies and requirements for the use, development and protection of land. This report provides information about the zone and overlay provisions that apply to the selected land. Information about the State and local policy, particular, general and operational provisions of the local planning scheme that may affect the use of this land can be obtained by contacting the local council or by visiting https://www.planning.vic.gov.au

This report is NOT a Planning Certificate issued pursuant to Section 199 of the Planning and Environment Act 1987. It does not include information about exhibited planning scheme amendments, or zonings that may abut the land. To obtain a Planning Certificate go to Titles and Property Certificates at Landata - https://www.landata.vic.gov.au

For details of surrounding properties, use this service to get the Reports for properties of interest.

To view planning zones, overlay and heritage information in an interactive format visit https://mapshare.maps.vic.gov.au/vicplan

For other information about planning in Victoria visit <u>https://www.planning.vic.gov.au</u>

Copyright (a) - State Government of Victoria Disclaimer: This content is provided for information purposes only. No claim is made as to the accuracy or authenticity of the content. The Victorian Government does not accept any liability to any person for the information provided. Read the full disclaimer at <a href="https://www.delwp.vic.gov.au/disclaimer">https://www.delwp.vic.gov.au/disclaimer</a>



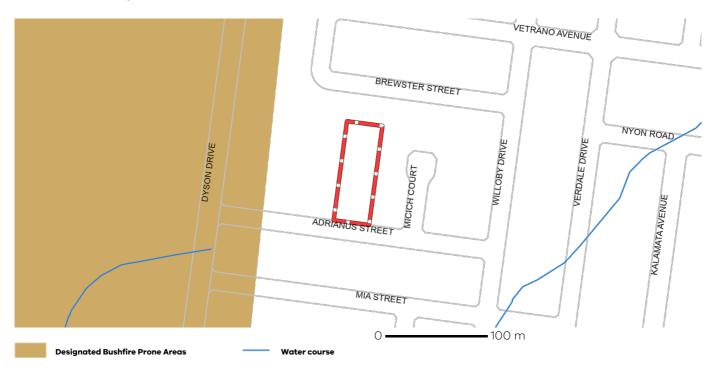
### **Designated Bushfire Prone Areas**

This parcel is not in a designated bushfire prone area.

No special bushfire construction requirements apply. Planning provisions may apply.

Where part of the property is mapped as BPA, if no part of the building envelope or footprint falls within the BPA area, the BPA construction requirements do not apply.

Note: the relevant building surveyor determines the need for compliance with the bushfire construction requirements.



Designated BPA are determined by the Minister for Planning following a detailed review process. The Building Regulations 2018, through adoption of the Building Code of Australia, apply bushfire protection standards for building works in designated BPA.

Designated BPA maps can be viewed on VicPlan at <u>https://mapshare.vic.gov.au/vicplan/</u> or at the relevant local council.

Create a BPA definition plan in VicPlan to measure the BPA.

Information for lot owners building in the BPA is available at <u>https://www.planning.vic.gov.au</u>.

Further information about the building control system and building in bushfire prone areas can be found on the Victorian Building Authority website https://www.vba.vic.gov.au. Copies of the Building Act and Building Regulations are available from http://www.legislation.vic.gov.au. For Planning Scheme Provisions in bushfire areas visit https://www.planning.vic.gov.au

## **Native Vegetation**

Native plants that are indigenous to the region and important for biodiversity might be present on this property. This could include trees, shrubs, herbs, grasses or aquatic plants. There are a range of regulations that may apply including need to obtain a planning permit under Clause 52.17 of the local planning scheme. For more information see Native Vegetation (Clause 52.17) with local variations in Native Vegetation (Clause 52.17) Schedule

To help identify native vegetation on this property and the application of Clause 52.17 please visit the Native Vegetation Information Management system https://nvim.delwp.vic.gov.au/and Native vegetation (environment.vic.gov.au) or please contact your relevant council.

You can find out more about the natural values on your property through NatureKit NatureKit (environment.vic.gov.au)

Copyright (a) - State Government of Victoria Disclaimer: This content is provided for information purposes only. No claim is made as to the accuracy or authenticity of the content. The Victorian Government does not accept any liability to any **Disclaimer:** This content is provided for information purposes only. person for the information provided. Read the full disclaimer at <u>https://www.delwp.vic.gov.au/disclaimer</u>